Proposed Deletions

ARCHAEOLOGICAL SITES RPS No. 50 - 99

PROPOSED DELETION FROM RECORD OF PROTECTED STRUCTURES

RPS No.73 Lady Well, Stephenstown, Co. Dublin



Other Designations:		Other Details:	
National or Recorded Monument	DU005-003	Date of Construction	Pre -1700
Architectural Conservation Area	Not Applicable	Structure Type	Holy Well
Ministerial Recommendation	Not Applicable	Date of Protection by	1993 Dublin County
under NIAH		Fingal County Council	Dev. Plan

Description

Natural spring well in water logged area at foot of ash tree.

Appraisal

Although venerated in living memory the stone-lined natural spring well is no longer visited. There are not sufficient structural remains of architectural interest present to warrant its retention in the Record of Protected Structures. Alternative protection for Lady Well exists under the National Monuments Acts 1930-2004, as a Record Monument RMP Ref No. DU005-003.

RECOMMENDATION: It is recommended that Lady Well, Stephenstown, Co. Dublin is deleted from the Record of Protected Structures

Proposed Deletion fron Record of Protected Structures

RPS No. 73

Lady Well, Stephenstown, Balbriggan, Co. Dublin

73

Architects Department, County Hall, Main Street, Swords

Date: May 2016

Scale @ A4: 1:5,000

ITM Grid Ref: E719304 N762368

RPS No.75 Chapel Site, Folkstown Lane, Folkstown Little, Co. Dublin



Other Designations:		Other Details:	
National or Recorded Monument	DU005-001	Date of Construction	Pre -1700
Architectural Conservation Area	Not Applicable	Structure Type	Chapel site
Ministerial Recommendation	Not Applicable	Date of Protection by	1993 Dublin County
under NIAH		Fingal County Council	Dev. Plan

Site of a chapel located within a field of rough pasture sloping down to a stream.

<u>Appraisal</u>

Within a field known as 'chapel meadow', this is the site of a chapel which may have served a nearby medieval settlement. There are no visible surface remains to warrant its retention in the Record of Protected Structures. Alternative protection for the chapel site exists under the National Monuments Acts 1930-2004, as a Record Monument RMP Ref No. DU005-001.

RECOMMENDATION: It is recommended that Chapel Site, Folkstown Lane, Folkstown Little, Co. Dublin is <u>deleted</u> from the Record of Protected Structures

Proposed Deletion fron Record of Protected Structures

RPS No. 75
 Chapel Site,
 Folkstown Lane,
 Folkstown Little,
 Balbriggan,
 Co. Dublin

75

Architects Department, County Hall, Main Street, Swords

Date: May 2016

Scale @ A4: 1:5,000

ITM Grid Ref: E718924 N762425

RPS No.76 Well, Folkstown Lane, Stephenstown, Co. Dublin



Other Designations:		Other Details:	
National or Recorded Monument	DU005-002	Date of Construction	Pre -1700
Architectural Conservation Area	Not Applicable	Structure Type	Holy Well
Ministerial Recommendation	Not Applicable	Date of Protection by	1993 Dublin County
under NIAH		Fingal County Council	Dev. Plan

Unenclosed natural spring.

Appraisal

Formerly rising from behind a boulder, this natural spring has been infilled. There are no structural remains present to warrant its retention in the Record of Protected Structures. Alternative protection for the well exists under the National Monuments Acts 1930-2004, as a Record Monument RMP Ref No. DU005-002.

RECOMMENDATION: It is recommended that Well, Folkstown Lane, Stephenstown, Co. Dublin is <u>deleted</u> from the Record of Protected Structures

Proposed Deletion fron Record of Protected Structures

RPS No. 76
 Well,
 Folkstown Lane,
 Stephenstown,
 Balbriggan,
 Co. Dublin

<mark>7</mark>6

Architects Department, County Hall, Main Street, Swords

Date: May 2016

Scale @ A4: 1:5,000

ITM Grid Ref: E718914 N762298

RPS No.77 Ring ditch, Matt Road, Stephenstown, Co. Dublin



Other Designations:		Other Details:	
National or Recorded Monument	DU005-005	Date of Construction	Pre -1700
Architectural Conservation Area	Not Applicable	Structure Type	Ring-ditch
Ministerial Recommendation under NIAH	Not Applicable	Date of Protection by Fingal County Council	1993 Dublin County Dev. Plan

A ring-ditch which is circa 16m in diameter.

Appraisal

This ring-ditch was identified on 1977 aerial photograph as a crop mark. It is not visible at ground level. There are no structural remains present to warrant its retention in the Record of Protected Structures. Alternative protection for the ring-ditch exists under the National Monuments Acts 1930-2004, as a Record Monument RMP Ref No. DU005-005.

RECOMMENDATION: It is recommended that Ring ditch, Matt Road, Stephenstown, Co. Dublin is <u>deleted</u> from the Record of Protected Structures



Proposed Deletion from Record of Protected Structures

RPS No. 077
Ring Ditch,
Matt Road,
Stephenstown,
Co. Dublin

<mark>7</mark>7

Architects Department, County Hall, Main Street, Swords

ITM Grid Ref: E719256 N761861

RPS No.79 Potential Site, Matt Road, Inch, Co. Dublin




Other Designations:		Other Details:	
National or Recorded Monument	Not Applicable	Date of Construction	Unknown
Architectural Conservation Area	Not Applicable	Structure Type	Unknown
Ministerial Recommendation	Not Applicable	Date of Protection by	1993 Dublin County
under NIAH		Fingal County Council	Dev. Plan

Potential earthwork.

Appraisal

There is no entry in the Record of Monuments and Places of a potential earthwork at this location. There are no structural remains present to warrant its retention in the Record of Protected Structures. Therefore this site is of no architectural or archaeological significance to warrant retention in the Record of Protected Structures.

RECOMMENDATION: It is recommended that Potential Site, Matt Road, Inch, Co. Dublin is <u>deleted</u> from the Record of Protected Structures





Proposed Deletion from Record of Protected Structures

Potential Site,
Matt Road,
Inch,
Co. Dublin

Architects Department, County Hall, Main Street, Swords

ITM Grid Ref: E719513 N761578

RPS No.81 Holy Well, Old Coach Road, Balrothery, Co. Dublin



Other Designations:		Other Details:	
National or Recorded Monument	DU005-057001	Date of Construction	Pre -1700
Architectural Conservation Area	Not Applicable	Structure Type	Holy Well
Ministerial Recommendation under NIAH	Not Applicable	Date of Protection by Fingal County Council	1993 Dublin County Dev. Plan

Former holy well formed by a round stone basin.

Appraisal

Stone lined well covered with dump material recently redug. There are insufficient structural remains present to warrant its retention in the Record of Protected Structures. Alternative protection for the Biddy Bough's Well exists under the National Monuments Acts 1930-2004, as a Record Monument RMP Ref No. DU005-057001.

RECOMMENDATION: It is recommended that Holy Well, Old Coach Road, Balrothery, Co. Dublin is deleted from the Record of Protected Structures



Proposed Deletion fron Record of Protected Structures

RPS No. 81

Holy Well, Old Coach Road, Balrothery, Co. Dublin

<mark>8</mark>1

Architects Department, County Hall, Main Street, Swords

Date: May 2016

Scale @ A4: 1:2,500

ITM Grid Ref: E719971 N761596

RPS No.87 Holy Well and Potential Site, Old Coach Road, Rosepark (Balrothery), Co. Dublin



Other Designations:		Other Details:	
National or Recorded Monument	DU005-057007	Date of Construction	Pre -1700
Architectural Conservation Area	Not Applicable	Structure Type	Holy Well
Ministerial Recommendation	Not Applicable	Date of Protection by	1993 Dublin County
under NIAH		Fingal County Council	Dev. Plan

Site of holy well that was formerly located in a hollow on a hillside but is now within the open space of a housing estate and has been piped and capped with concrete.

Appraisal

The original well site has been completely altered by the landscaping of the open space that raised the surrounding ground level significantly with a manhole cover now marking the location of the well. There are not sufficient structural remains present to warrant its retention in the Record of Protected Structures. Alternative protection for the well exists under the National Monuments Acts 1930-2004, as a Record Monument RMP Ref No. DU005-057007.

RECOMMENDATION: It is recommended that Holy Well and Potential Site, Old Coach Road, Rosepark (Balrothery), Co. Dublin is <u>deleted</u> from the Record of Protected Structures



Proposed Deletion from Record of Protected Structures

 RPS No. 87
 Holy Well & Potential Site, Rosepark,
 Balrothery,
 Co. Dublin

87

Architects Department, County Hall, Main Street, Swords

Date: May 2016

Scale @ A4: 1:2,500

ITM Grid Ref: E720136 N761175

RPS No.89 Ring Ditch, Gibbonsmoor (Balrothery), Co. Dublin




Other Designations:		Other Details:	
National or Recorded Monument	DU005-014	Date of Construction	Pre -1700
Architectural Conservation Area	Not Applicable	Structure Type	Ring-ditch
Ministerial Recommendation	Not Applicable	Date of Protection by	1993 Dublin County
under NIAH		Fingal County Council	Dev. Plan

A ring-ditch which is circa 20m in diameter.

Appraisal

Ring-ditch was identified from an aerial photograph as a crop mark but not visible at ground level. There are no structural remains present to warrant its retention in the Record of Protected Structures. Alternative protection for the ring ditch exists under the National Monuments Acts 1930-2004, as a Record Monument RMP Ref No. DU005-014.

RECOMMENDATION: It is recommended that Ring Ditch, Gibbonsmoor (Balrothery), Co. Dublin is <u>deleted</u> from the Record of Protected Structures



Proposed Deletion from Record of Protected Structures

RPS No. 089
Ring-Ditch,
Gibbonsmoor,
(Balrothery),
Co. Dublin

Architects Department, County Hall, Main Street, Swords

ITM Grid Ref: E719356 N760927

RPS No.93 Ring-Ditch, Hampton Demesne, Co. Dublin




Other Designations:		Other Details:	
National or Recorded Monument	DU005-015	Date of Construction	Pre -1700
Architectural Conservation Area	Not Applicable	Structure Type	Ring-ditch
Ministerial Recommendation	Not Applicable	Date of Protection by	1993 Dublin County
under NIAH		Fingal County Council	Dev. Plan

A ring-ditch which is circa 10m in diameter.

Appraisal

Ring-ditch was identified from an aerial photograph as a crop mark but not visible at ground level. There are no structural remains present to warrant its retention in the Record of Protected Structures. Alternative protection for the ring ditch exists under the National Monuments Acts 1930-2004, as a Record Monument RMP Ref No. DU005-015.

RECOMMENDATION: It is recommended that Ring-Ditch, Hampton Demesne, Co. Dublin is <u>deleted</u> from the Record of Protected Structures



Proposed Deletion from Record of Protected Structures

RPS No. 093
Ring-Ditch,
Hampton Demesne,
Co. Dublin

Architects Department, County Hall, Main Street, Swords

ITM Grid Ref: E721009 N761253

RPS No.95 Ringfort Possible Site, Kilsough, Co. Dublin




Other Designations:		Other Details:	
National or Recorded Monument	DU005-006001	Date of Construction	Pre -1700
Architectural Conservation Area	Not Applicable	Structure Type	Enclosure
Ministerial Recommendation	Not Applicable	Date of Protection by	1993 Dublin County
under NIAH		Fingal County Council	Dev. Plan

The enclosure site is not visible as a housing development has been built on the lands and the site is now within the property boundary of No. 26 The Chantries, Balbriggan.

Appraisal

An oval crop mark of a levelled enclosure on a South-west facing slope was identified on an old aerial photograph, however "The Chantries" housing development now occupies the site and there are no visible remains at ground level. As there are no structural remains present it does not warrant retention in the Record of Protected Structures. Alternative protection for the ringfort exists under the National Monuments Acts 1930-2004, as a Record Monument RMP Ref No. DU015-006001.

RECOMMENDATION: It is recommended that Ringfort Possible Site, Kilsough, Co. Dublin is deleted from the Record of Protected Structures



Proposed Deletion from Record of Protected Structures

RPS No. 95

Ringfort Possible Site, Kilsough, Co. Dublin

Architects Department, County Hall, Main Street, Swords

Date: May 2016

Scale @ A4: 1:2,500

ITM Grid Ref: E720527 N762162