Proposed Deletions ARCHAEOLOGICAL SITES RPS No. 350 - 399 RPS No.355 Earthwork Unclassified, Seatown Road, Seatown West (Swords), Co. Dublin



| Other Designations: | | Other Details: | |
|---------------------------------|----------------|-----------------------|--------------------|
| National or Recorded Monument | DU011-036 | Date of Construction | Pre -1700 |
| Architectural Conservation Area | Not Applicable | Structure Type | Site of Earthwork |
| Ministerial Recommendation | Not Applicable | Date of Protection by | 1993 Dublin County |
| under NIAH | | Fingal County Council | Dev. Plan |

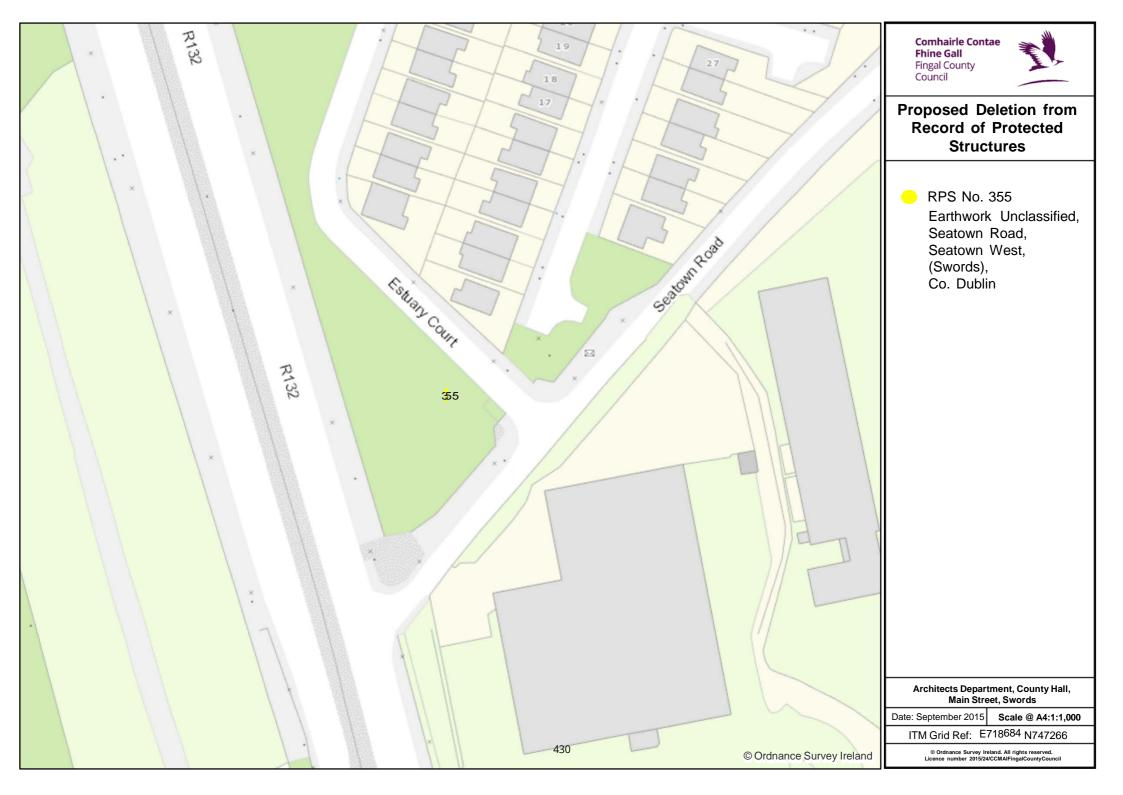
Description

Site of earthwork.

<u>Appraisal</u>

Site shown on Duncan's 1821 map. Now under Estuary Court housing estate. There are no structural remains present above ground to warrant retention in the Record of Protected Structures. Alternative protection for the earthwork site exists under the National Monuments Acts 1930-2004, as a Record Monument RMP Ref No. DU011-036.

RECOMMENDATION: It is recommended that Earthwork Unclassified, Seatown Road, Seatown West (Swords), Co. Dublin is <u>deleted</u> from the Record of Protected Structures.



RPS No.371 St. Werburgh's Well, Airside Business Park, Lakeshore Drive, Crowcastle (Swords), Co. Dublin



| Other Designations: | | Other Details: | |
|---------------------------------|----------------|-----------------------|--------------------|
| National or Recorded Monument | DU011-045 | Date of Construction | Pre -1700 |
| Architectural Conservation Area | Not Applicable | Structure Type | Holy Well Site |
| Ministerial Recommendation | Not Applicable | Date of Protection by | 1993 Dublin County |
| under NIAH | | Fingal County Council | Dev. Plan |

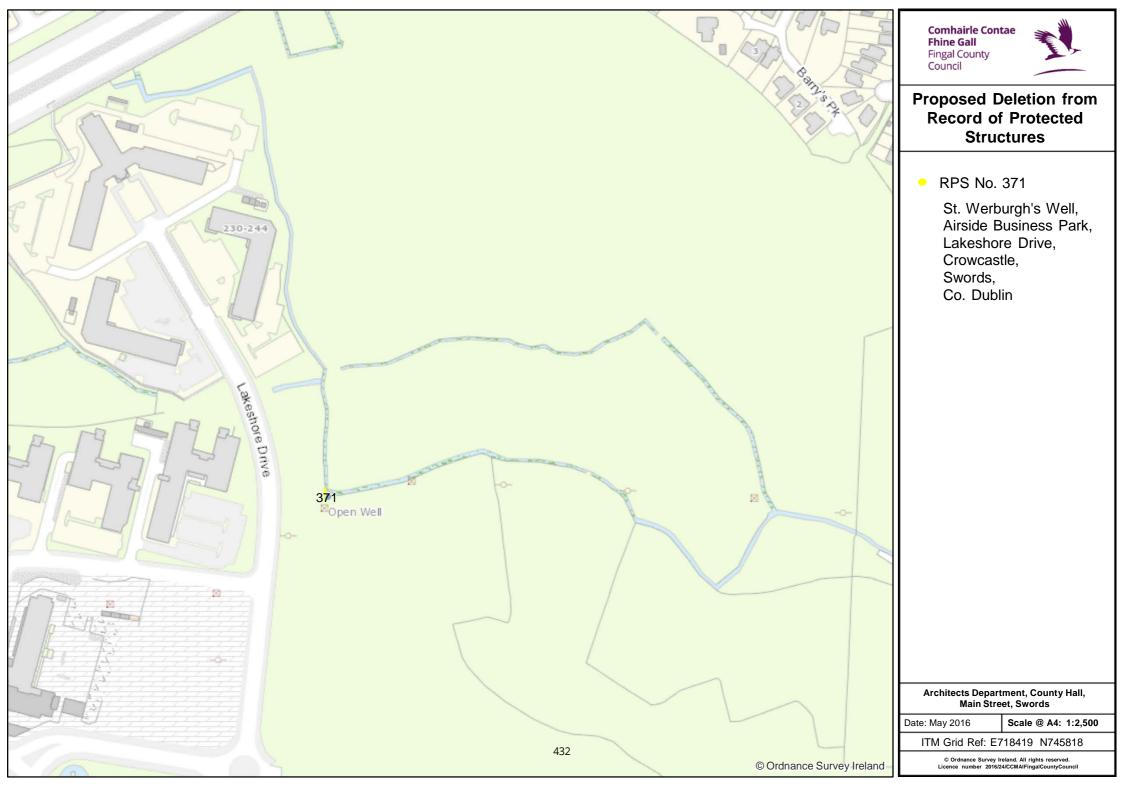
Description

Natural spring well.

<u>Appraisal</u>

The well site had become overgrown but was re-dug by enthusiasts in 2011in a different position. There are no original structural remains present to warrant retention in the Record of Protected Structures. Alternative protection for St Werburgh's well exists under the National Monuments Acts 1930-2004, as a Record Monument RMP Ref No. DU011-045.

RECOMMENDATION: It is recommended that St. Werburgh's Well, Airside Business Park, Lakeshore Drive, Crowcastle (Swords), Co. Dublin is <u>deleted</u> from the Record of Protected Structures.



RPS No.375 Cemetery, Naul Road, Brackenstown, Co. Dublin



| Other Designations: | | Other Details: | |
|---------------------------------|----------------|-----------------------|--------------------|
| National or Recorded Monument | DU011-032 | Date of Construction | Pre -1700 |
| Architectural Conservation Area | Not Applicable | Structure Type | Burial Ground |
| Ministerial Recommendation | Not Applicable | Date of Protection by | 1993 Dublin County |
| under NIAH | | Fingal County Council | Dev. Plan |

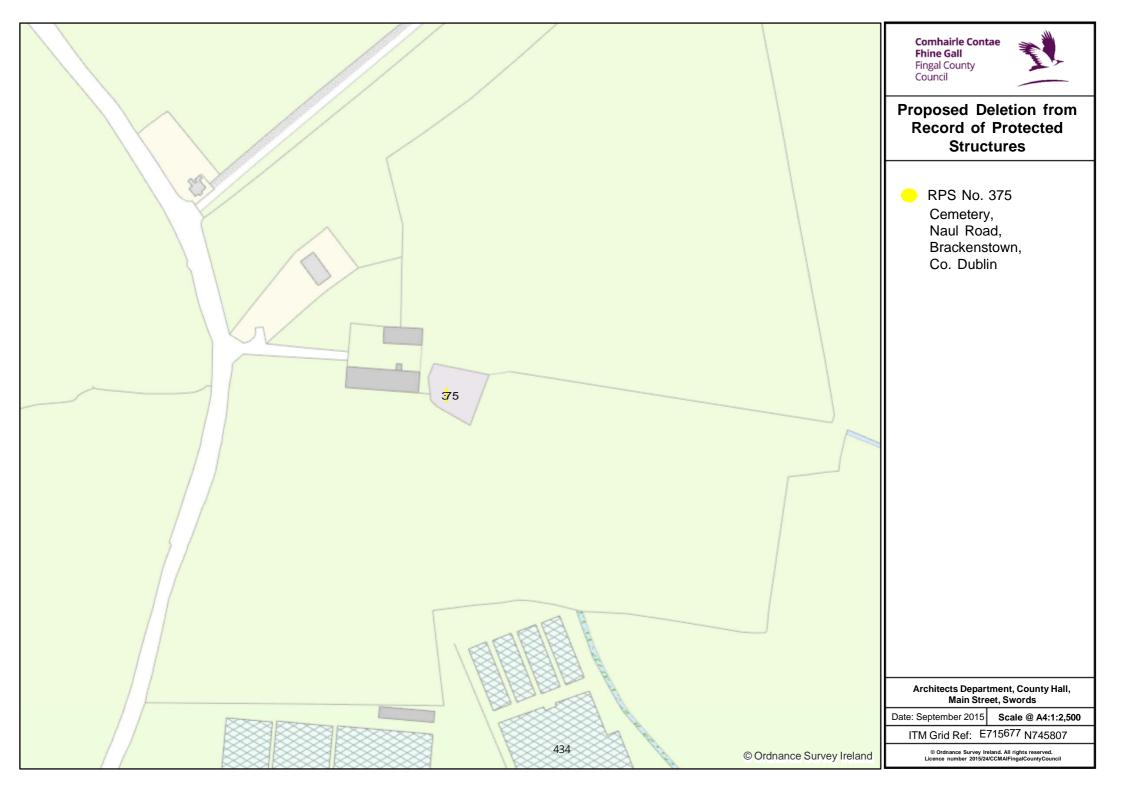
Description

Site of a family graveyard.

<u>Appraisal</u>

Shown on Duncan's 1821 map and the 1st Edition ordnance Survey map as a 'Family Graveyard, Disused'. It is associated with Brackenstown House. Now overgrown. There are no structural remains present to warrant retention in the Record of Protected Structures. Alternative protection for the cemetery exists under the National Monuments Acts 1930-2004, as a Record Monument RMP Ref No. DU011-032.

RECOMMENDATION: It is recommended that Cemetery, Naul Road, Brackenstown, Co. Dublin is <u>deleted</u> from the Record of Protected Structures.



RPS No.377 Dwelling site, off Rathbeale Road, Rathbeale, Co. Dublin



| Other Designations: | | Other Details: | |
|--|----------------|--|---------------------------------|
| National or Recorded Monument | DU011-015 | Date of Construction | Pre 1700 |
| Architectural Conservation Area | Not Applicable | Structure Type | Dwelling Site |
| Ministerial Recommendation under NIAH | Not Applicable | Date of Protection by Fingal County Council | 1993 Dublin County Dev. Plan |

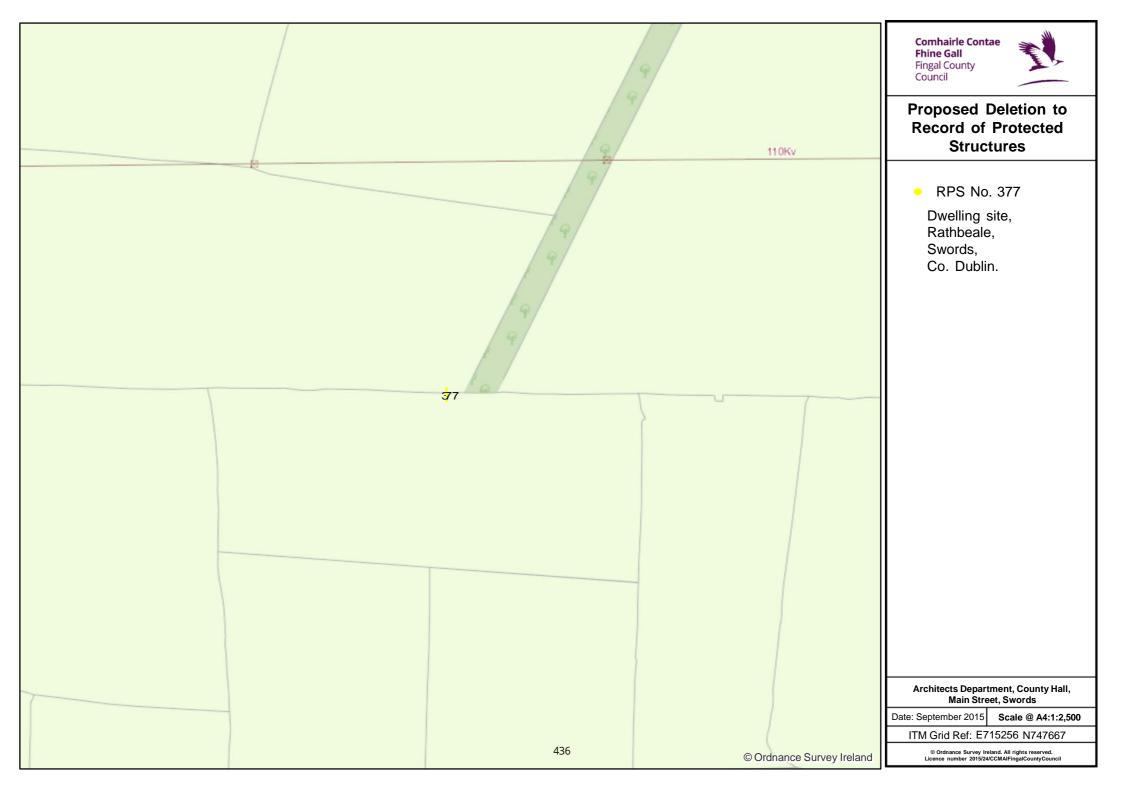
Description

The site of a dwelling in a field.

<u>Appraisal</u>

Duncan's map of 1821 shows a dwelling on an east facing slope. However, there are no structural remains present to warrant its retention in the Record of Protected Structures. The site is described a redundant record on the Record of Monuments and Places, and so it appears not to be of either special architectural or archaeological interest.

RECOMMENDATION: It is recommended that Dwelling site, off Rathbeale Road, Rathbeale, Co. Dublin is <u>deleted</u> from the Record of Protected Structures.



RPS No.378 Fortifications (possible), off Rathbeale Road, Rathbeale (Swords), Co. Dublin



| Other Designations: | | Other Details: | |
|--|----------------|--|---------------------------------|
| National or Recorded Monument | DU011-016 | Date of Construction | Pre 1700 |
| Architectural Conservation Area | Not Applicable | Structure Type | Site of earthwork |
| Ministerial Recommendation under NIAH | Not Applicable | Date of Protection by Fingal County Council | 1993 Dublin County Dev. Plan |

Description

A series of gullies running NE-SW in a field were identified immediately east of what was the Dublin-Knocksedan-Grace Dieu Coach Road, now New Dairy Lane.

<u>Appraisal</u>

There are insufficient structural remains present above ground to warrant retention in the Record of Protected Structures. Alternative protection for the Fortifications site exists under the National Monuments Acts 1930-2004 as Recorded Monument RMP Ref DU011-016

RECOMMENDATION: It is recommended that Fortifications (possible), off Rathbeale Road, Rathbeale (Swords), Co. Dublin is <u>deleted</u> from the Record of Protected Structures.

