Proposed Deletions ARCHAEOLOGICAL SITES RPS No. 1 - 49



RPS No.5 St Brigid's Well, Tobersool Lane, Tobersool, Co. Dublin

Other Designations:		Other Details:	
National or Recorded Monument	DU001-001	Date of Construction	Pre -1700
Architectural Conservation Area	Not Applicable	Structure Type	Holy Well
Ministerial Recommendation under NIAH	Not Applicable	Date of Protection by Fingal County Council	1983 Dublin County Dev. Plan

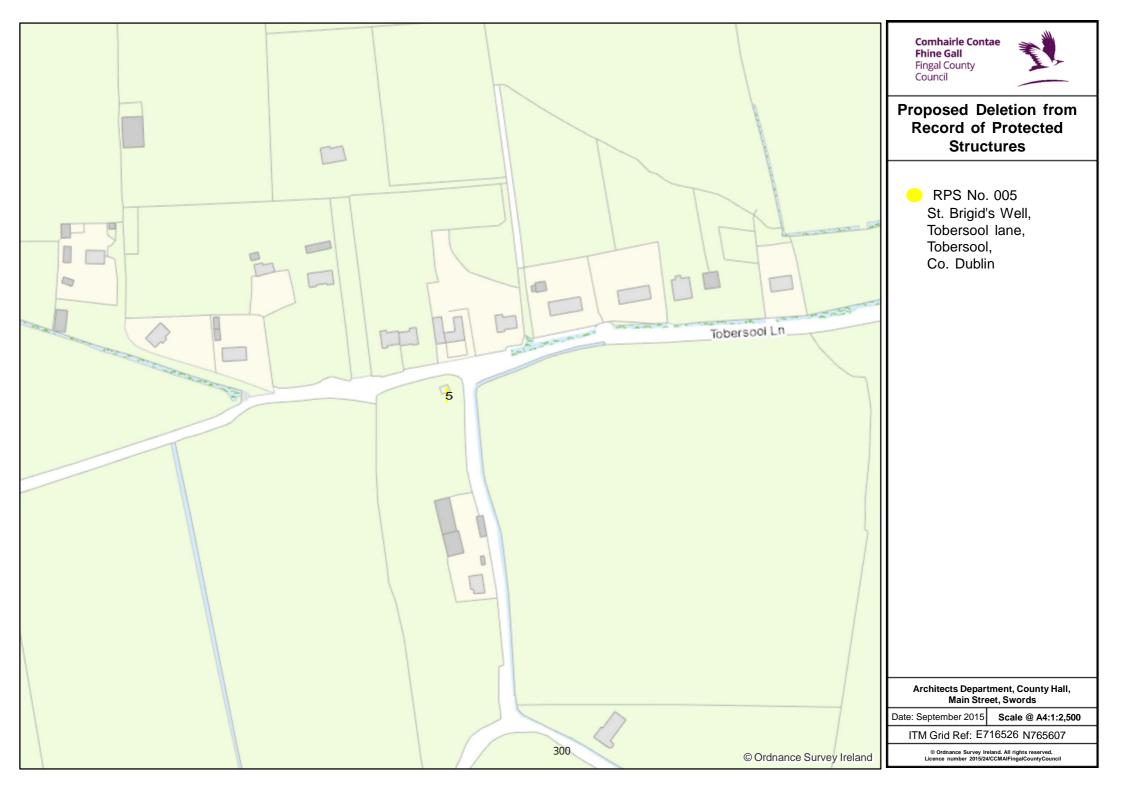
Description

A holy well that is a natural spring covered with corrugated iron and overgrown.

<u>Appraisal</u>

A holy well that formerly had a pattern day but is no longer venerated. The holy well is thought to have the cure for sore eyes. There are not sufficient structural remains of architectural interest present to warrant its retention in the Record of Protected Structures. Alternative protection for the holy well exists under the National Monuments Acts 1930-2004 as a Record Monument RMP Ref No. DU001-001.

RECOMMENDATION: It is recommended that St Brigid's Well, Tobersool Lane, Tobersool, Co. Dublin is <u>deleted</u> from the Record of Protected Structures





RPS No.9 Potential Site, Balscadden, Co. Dublin

Other Designations:		Other Details:	
National or Recorded Monument	Not Applicable	Date of Construction	Unknown
Architectural Conservation Area	Not Applicable	Structure Type	Unknown
Ministerial Recommendation under NIAH	Not Applicable	Date of Protection by Fingal County Council	1993 Dublin County Dev. Plan

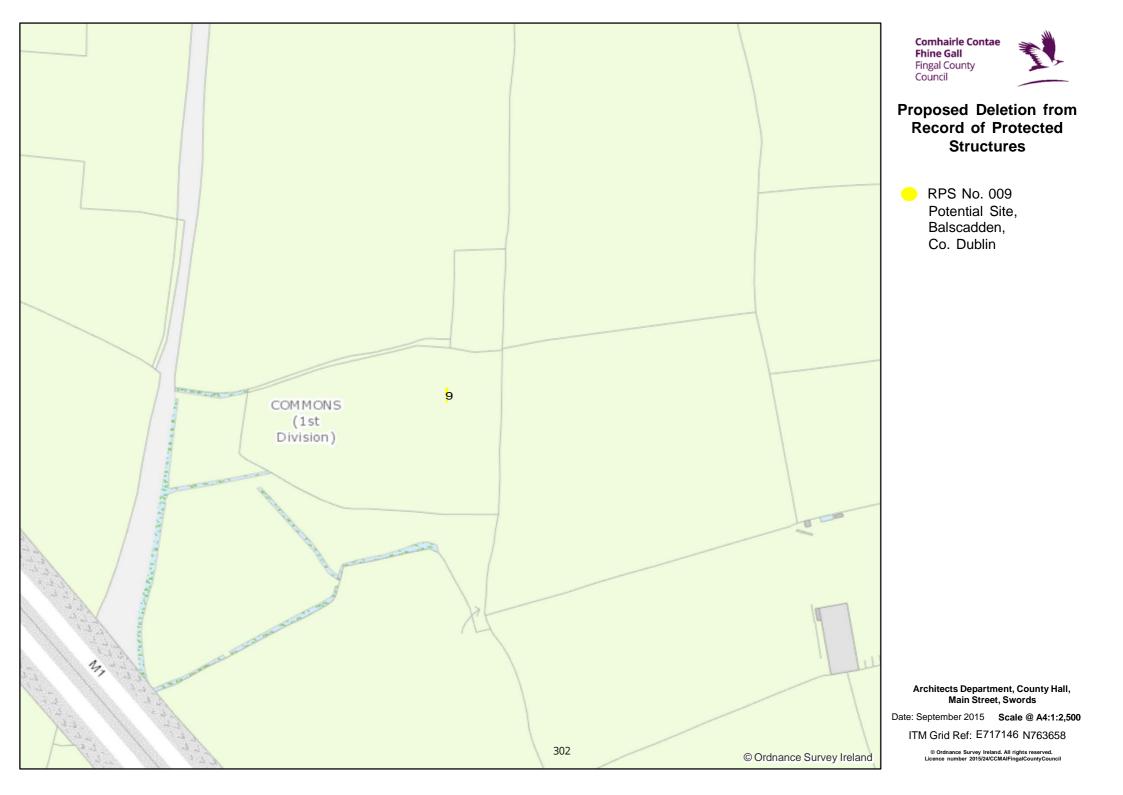
Description

Potential earthwork.

<u>Appraisal</u>

There is no entry in the Record of Monuments and Places of a potential earthwork at this location. There are no surface remains. Therefore this site is of no architectural or archaeological significance to warrant retention in the Record of Protected Structures.

RECOMMENDATION: It is recommended that Potential Site, Balscadden, Co. Dublin is <u>deleted</u> from the Record of Protected Structures





RPS No.10 Potential Site, Balscadden, Co. Dublin

Other Designations:		Other Details:	
National or Recorded Monument	DU004-003	Date of Construction	Pre -1700
Architectural Conservation Area	Not Applicable	Structure Type	Enclosure
Ministerial Recommendation	Not Applicable	Date of Protection by	1993 Dublin County
under NIAH		Fingal County Council	Dev. Plan

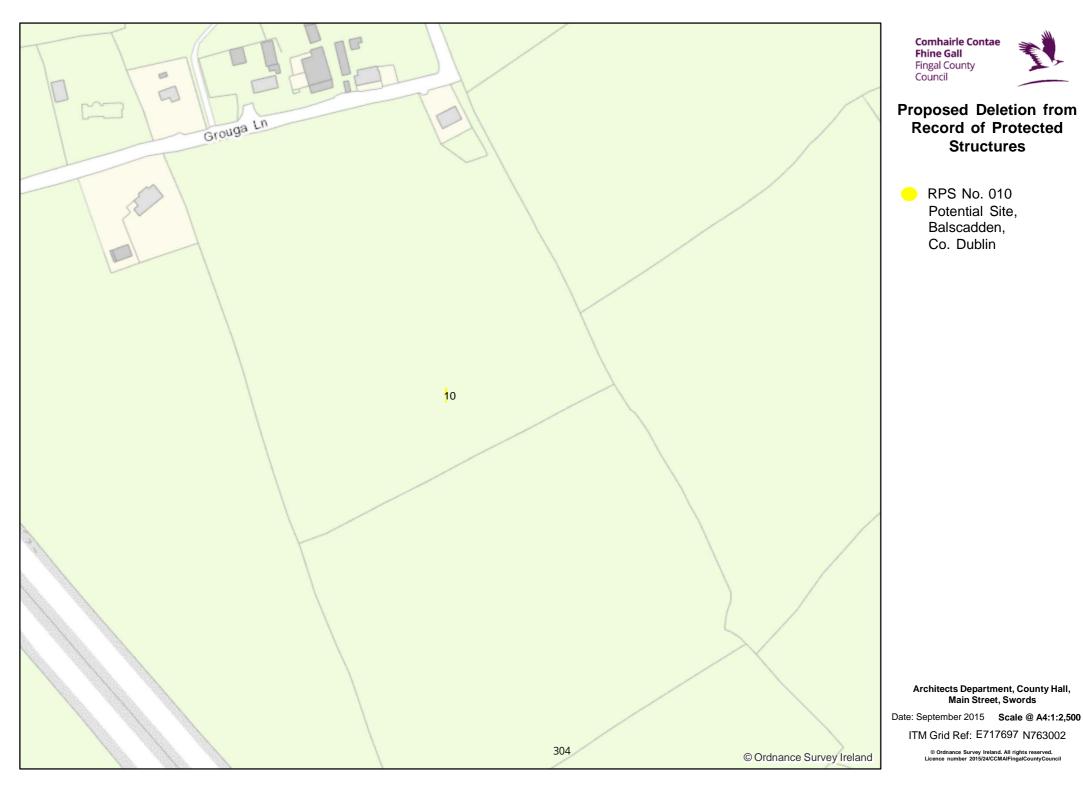
Description

Crop mark of a roughly circular enclosure (c.50m diam.) with a levelled field bank radiating from the north.

<u>Appraisal</u>

The enclosure was identified on a 1971 aerial photograph (CUCAP, BGL 6) as a crop mark but was not visible at ground level. There are no surface remains present to warrant its retention in the Record of Protected Structures. Alternative protection for the enclosure site exists under the National Monuments Acts 1930-2004, as a Record Monument RMP Ref No. DU004-003

RECOMMENDATION: It is recommended that Potential Site, Balscadden, Co. Dublin is <u>deleted</u> from the Record of Protected Structures





RPS No.11 Lady Well, Flemingtown Lane, Flemingtown, Co. Dublin

Other Designations:		Other Details:	
National or Recorded Monument	DU001-004	Date of Construction	Pre -1700
Architectural Conservation Area	Not Applicable	Structure Type	Holy Well
Ministerial Recommendation	Not Applicable	Date of Protection by	1983 Dublin County
under NIAH		Fingal County Council	Dev. Plan

Description

Roughly circular natural spring well, within an area of natural rock outcrop.

<u>Appraisal</u>

Circular water filled depression into which modern drains empty. Used as a dumping ground in recent years. There are not sufficient structural remains of architectural interest present to warrant its retention in the Record of Protected Structures. Alternative protection for the holy well exists under the National Monuments Acts 1930-2004, as a Record Monument RMP Ref No. DU001-004.

RECOMMENDATION: It is recommended that Lady Well, Flemingtown Lane, Flemingtown, Co. Dublin is <u>deleted</u> from the Record of Protected Structures





Proposed Deletion from Record of Protected Structures

> RPS No. 011 Lady Well, Flemington Lane, Flemington, Co. Dublin

Architects Department, County Hall, Main Street, Swords Date: September 2015 Scale @ A4:1:2,500 ITM Grid Ref: E718191 N764338

© Ordnance Survey Ireland. All rights reserved. Licence number 2015/24/CCMAIFingalCountyCouncil