PHOTOMONTAGES

Project No. 6973
CHURCH FIELDS EAST

for

Client: Fingal County Council

Date: 31 May 2023

Document Number: RP01

Brady Shipman Martin

Mountpleasant Business Centre Ranelagh Dublin D06 X7P8

Tel: +353 (0)1 208 1900 Email: mail@bradyshipmanmartin.com



Project Number:	6973	Document Number:	RP01			Revision:		00				
Project Name:	CHURCH FIELDS EAST	Document Title:	PHOTOMONTAGES			Date:		31 May 2023				
CONTENTS AMENDMENT RECORD												
This report has b	een issued and amended as follows:											
REVISION	DESCRIPTION			DATE PREPARE			CHEC	KED BY				
00	View Location Map and 6 no. of Photomontages			31 May 2023	KM		ТВ					
						_						

PHOTOMONTAGE TABLE OF CONTENT														
Day:	31													
Month:	05													
Year:	23													
FIGURE NUMBER	REVIS	ION												
1.0	00													
1.1.1	00													
1.1.2	00													
1.1.3	00													
1.2.1	00													
1.2.2	00													
1.2.3	00													
1.3.1	00													
1.3.2	00													
1.3.3	00													
1.4.1	00													
1.4.2	00													
1.4.3	00													
1.5.1	00													
1.5.2	00													
1.5.3	00													
1.6.1	00													
1.6.2	00													

Project Number:6973Document Number:RP01Revision:00Project Name:CHURCH FIELDS EASTDocument Title:PHOTOMONTAGESDate:31 May 2023





Figure: 1.1.1

1 Rev: 00 View 1 from Wllview Avenue As Existing Est. 1968

< 73.7° / 24mm

Project Number: 6973 Document Number: RP01 Revision: 00 CHURCH FIELDS EAST 31 May 2023 PHOTOMONTAGES Date: Project Name: Document Title:



< 73.7° / 24mm

< 65.5° / 28mm

< 54.4° / 35mm

< 39.6° / 50mm

< 28.8° / 70mm

ANGLE OF VISION / LENS FOCAL LENGTH

70mm / 28.8° >

50mm / 39.6° >

35mm / 54.4° >

28mm / 65.5° >

24mm / 73.7° >

Figure: 1.1.2

2 Rev: 00 View 1 from Wllview Avenue As Permitted Est. 1968





< 73.7° / 24mm

< 65.5° / 28mm

< 54.4° / 35mm

< 39.6° / 50mm

< 28.8° / 70mm

ANGLE OF VISION / LENS FOCAL LENGTH

70mm / 28.8° >

50mm / 39.6° >

35mm / 54.4° >

28mm / 65.5° >

24mm / 73.7° >

Figure: 1.1.3

Rev: 00 View 1 from Wllview Avenue As Proposed - Including Permitted development [1968]



Project Number: 6973 Document Number: RP01 Revision: 00 Project Name: CHURCH FIELDS EAST PHOTOMONTAGES 31 May 2023 Document Title: Date:







Project Number:6973Document Number:RP01Revision:00Project Name:CHURCH FIELDS EASTDocument Title:PHOTOMONTAGESDate:31 May 2023



Figure: 1.3.1

Rev: 00
View 3 from R121
As Existing



Project Number:6973Document Number:RP01Revision:00Project Name:CHURCH FIELDS EASTDocument Title:PHOTOMONTAGESDate:31 May 2023



Figure: 1.3.2

Rev: 00
View 3 from R121
As Permitted

Est. 1968



Project Number: 6973 Document Number: RP01 Revision: 00 CHURCH FIELDS EAST 31 May 2023 PHOTOMONTAGES Date: Project Name: Document Title:



Figure: 1.3.3

Rev: 00View 3 from R121 As Proposed - Including Permitted development [5st. 1968] 24mm / 73.7°



THE IMAGE ABOVE IS A PANORAMA ASSEMBLED FROM TWO OR MORE PHOTOGRAPHS

Figure: 1.4.1 Rev: 00
View 4 from Mulhuddart Cemetery

As Existing Est. 1968

BSM Brady Shipman Martin. Built. Environment



THE IMAGE ABOVE IS A PANORAMA ASSEMBLED FROM TWO OR MORE PHOTOGRAPHS

Figure: 1.4.2 Rev: 00
View 4 from Mulhuddart Cemetery

Brady Shipman Martin. Built. Environment




THE IMAGE ABOVE IS A PANORAMA ASSEMBLED FROM TWO OR MORE PHOTOGRAPHS

As Proposed - Including Permitted development [5st 1968]




Built. Environment



THE IMAGE ABOVE IS A PANORAMA ASSEMBLED FROM TWO OR MORE PHOTOGRAPHS


As Existing Est.

Brady Shipman Martin. Built. Environment



THE IMAGE ABOVE IS A PANORAMA ASSEMBLED FROM TWO OR MORE PHOTOGRAPHS

Brady Shipman Martin. Built. Environment



Red Outline represents size and location of proposed development hidden from this viewpoint

Document Number: RP01 Project Number: 6973 Revision: 00 CHURCH FIELDS EAST 31 May 2023 Document Title: PHOTOMONTAGES Date: Project Name:



1 Rev: 00
View 6 from Our Lady's Well As Existing Est. 1968

Brady Shipman Martin. Built. Environment.

Project Number: 6973 Document Number: RP01 Revision: 00 CHURCH FIELDS EAST 31 May 2023 PHOTOMONTAGES Date: Document Title: Project Name:

< 73.7° / 24mm

< 65.5° / 28mm

< 54.4° / 35mm

Red Outline represents size and location of proposed development hidden from this viewpoint

< 39.6° / 50mm

< 28.8° / 70mm

ANGLE OF VISION / LENS FOCAL LENGTH

70mm / 28.8° >

50mm / 39.6° >

35mm / 54.4° >

28mm / 65.5° > 24mm / 73.7° >

Figure: 1.6.2

Rev: 00 View 6 from Our Lady's Well As Proposed - Including Permitted development [1968]

