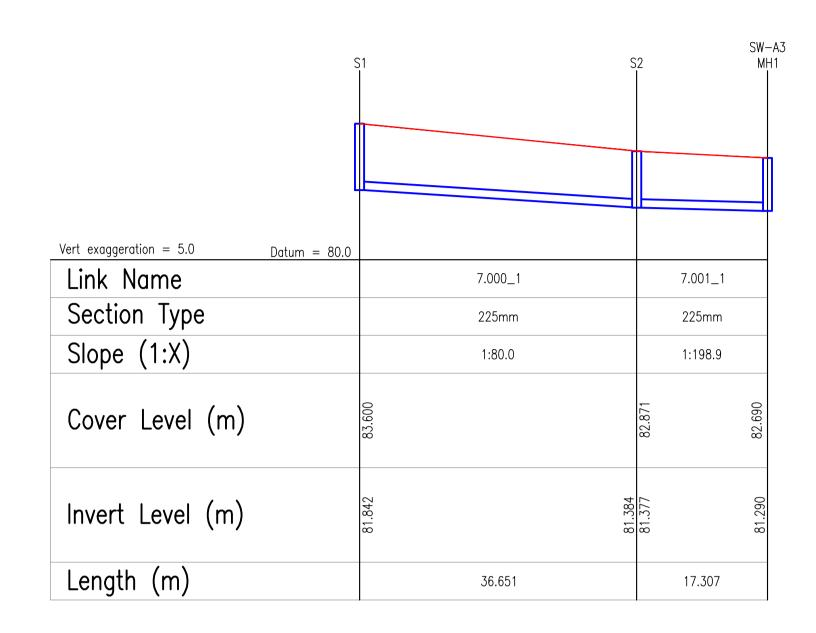
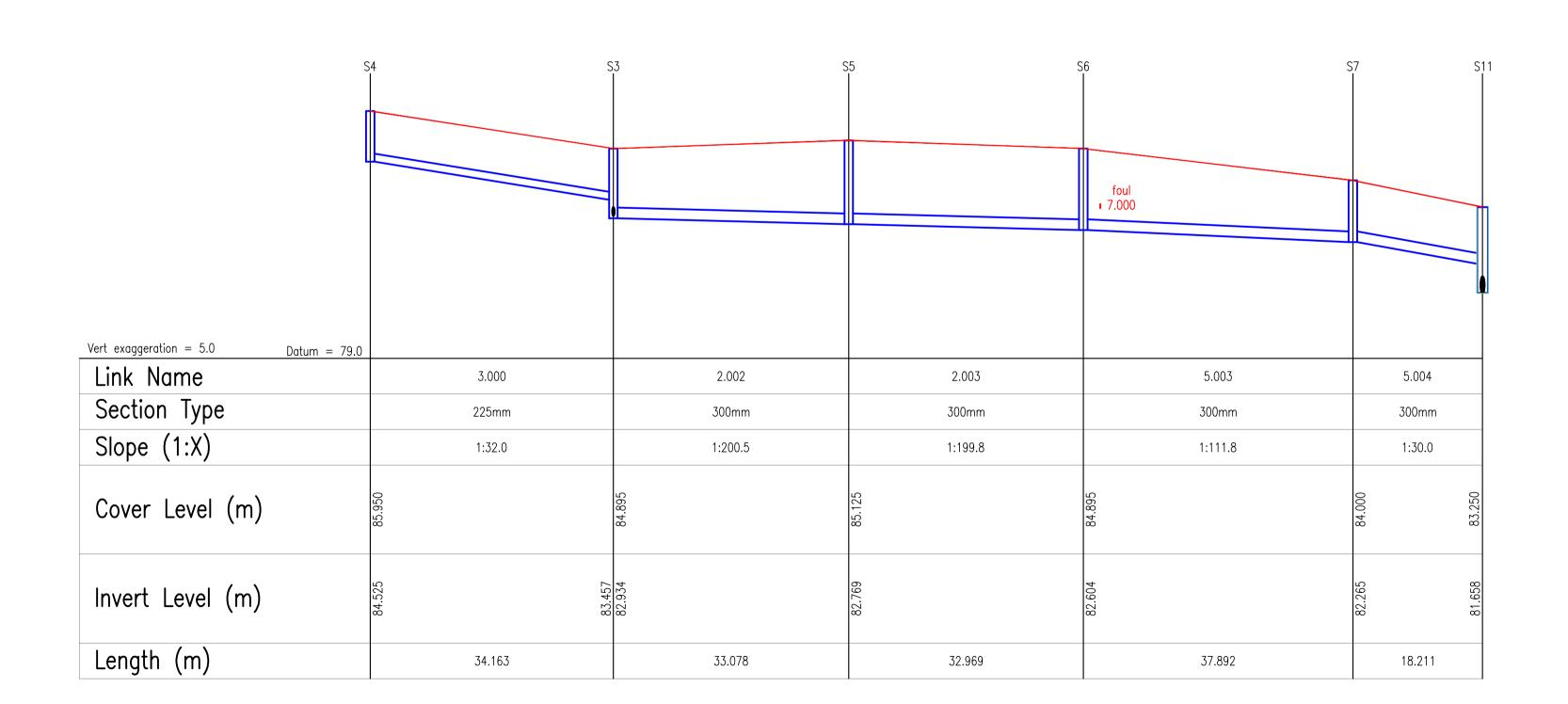
NOTES:

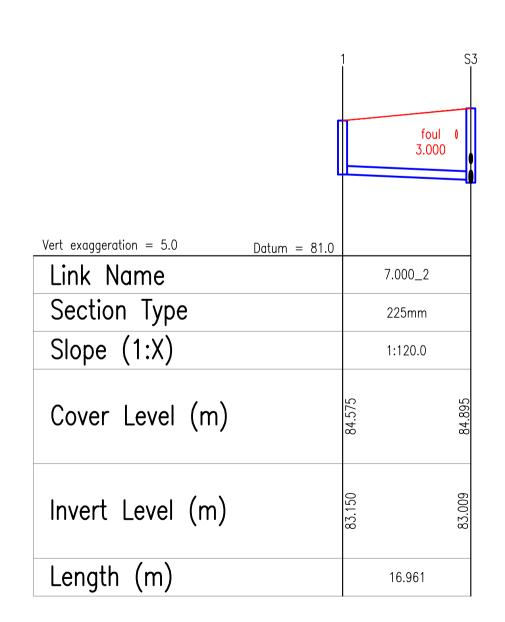
- 1. DO NOT SCALE, USE FIGURED DIMENSIONS ONLY.
- 2. THIS DRAWING IS TO BE READ IN CONJUNCTION WITH ALL OTHER RELEVANT ARCHITECTURAL AND ENGINEERING DRAWINGS.

ALL TRENCHES IN EXPOSED ROCK TO BE LINED WITH LIQUID BITUMEN SPRAY IMMEDIATELY AFTER EXPOSURE.

	S29	S25 S24		S23 S22		S21	S20 S	510 SW-2
		foul foul 5.001 1.012						
Vert exaggeration = 5.0 Datum	= 79.0							
Link Name	4.000	6.001	6.002	6.003	6.004	6.005	6.006	4.007
Section Type	225mm	225mm	225mm	225mm	225mm	300mm	300mm	300mm
Slope (1:X)	1:65.7	1:199.6	1:200.3	1:196.5	1:199.5	1:198.9	1:198.7	1:200.7
Cover Level (m)	83.750	82.960		83.060		83.325	83.185	83.405
Invert Level (m)	82.331	81.699		81.475		81.253	81.171	81.122
Length (m)	41.549	14.170	30.647	10.416	33.718	16.307	9.737	9.632







REF: CDS23001981

## REFER TO DRAWING 20-074-T4200 FOR THE PLAN VIEW OF THE DRAINAGE LAYOUT

_	31/ 05/ 23	ISSUED FOR PLANNING	MS	IW
REV.	DATE	AMENDMENT	DRN	APPD

FOR PLANNING



BLOCK S, EASTPOINT BUSINESS PARK, ALFIE BYRNE ROAD, DUBLIN D03 H3F4 IRELAND. Tel: (01) 664 8900

Email: info@waterman-moylan.ie www.waterman-moylan.ie

CLIENT	FINGAL COUNTY COUNCIL
ARCHITECT	WALSH & ASSOCIATES
PROJECT	CHURCH FIELDS EAST
TITLE	
	SURFACE WATER LONG SECTIONS - SHEET 2

DRAWN

DESIGNED

JB

W

DATE

MAY 2023

SCALE

JOB NO.

DRG. NO.

REVISION

500@A1 20-074 T4241 -