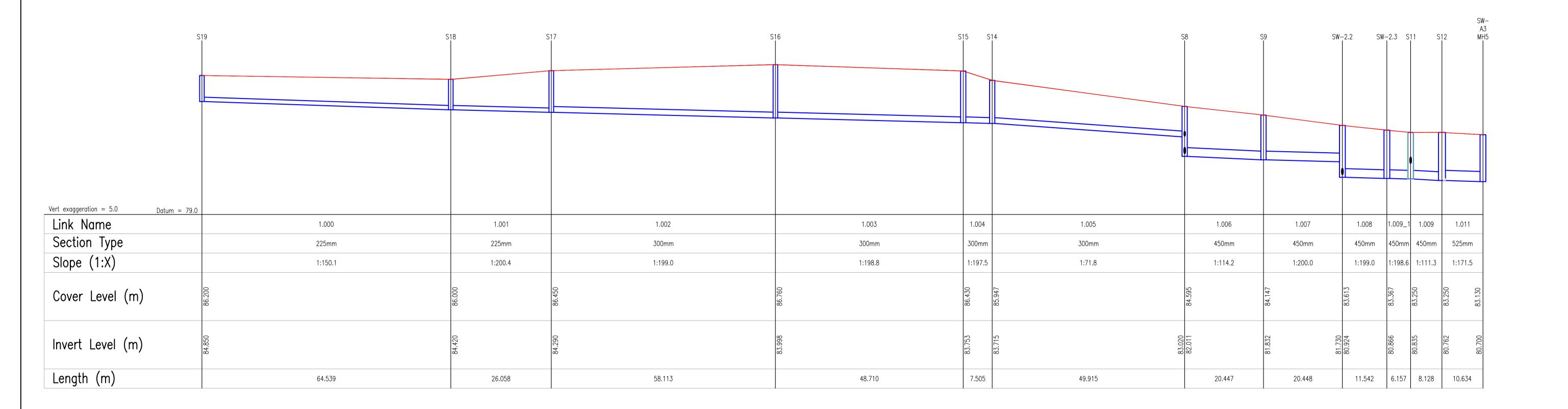
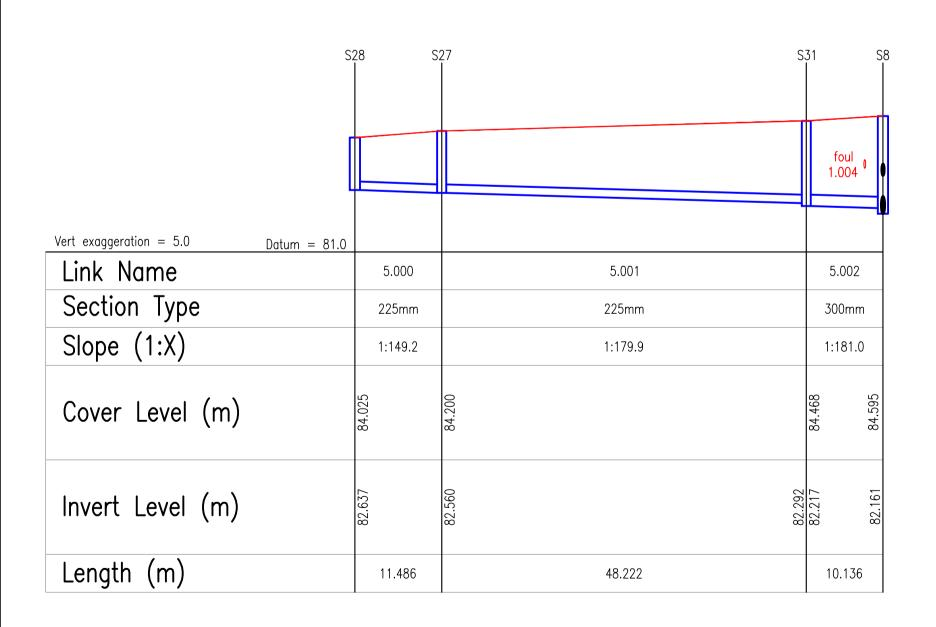
ALL TRENCHES IN EXPOSED ROCK TO BE LINED WITH LIQUID BITUMEN SPRAY IMMEDIATELY AFTER EXPOSURE.

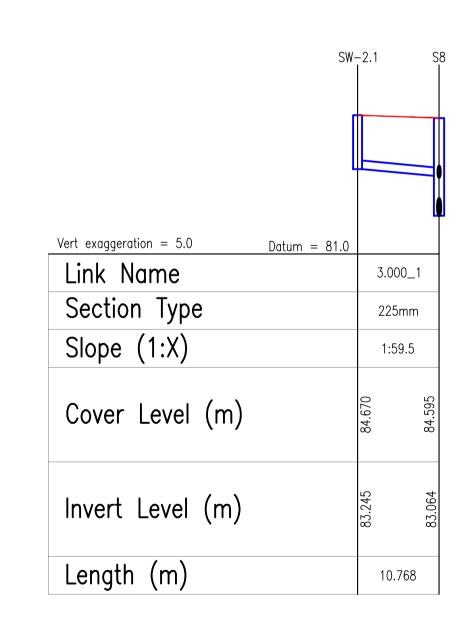
NOTES:


1. DO NOT SCALE. USE FIGURED DIMENSIONS ONLY.

2. THIS DRAWING IS TO BE READ IN CONJUNCTION WITH ALL OTHER RELEVANT ARCHITECTURAL AND ENGINEERING DRAWINGS.











REFER TO DRAWING 20-074-T4200 FOR THE PLAN VIEW OF THE DRAINAGE LAYOUT

KEV.	DATE	AWENDWENT	DKN	APPL
REV.	DATE	AMENDMENT	DRN	APPD
_	31/ 05/ 23	ISSUED FOR PLANNING	MS	IW

FOR PLANNING



BLOCK S, EASTPOINT BUSINESS PARK, ALFIE BYRNE ROAD, DUBLIN D03 H3F4 IRELAND. Tel: (01) 664 8900 Email: info@waterman-moylan.ie www.waterman-moylan.ie

CLIENT	FINGAL COUNTY COUNCIL						
ARCHITECT	WALSH & ASSOCIATES						
PROJECT CHURCH FIELDS EAST							
SURFACE WATER LONG SECTIONS — SHEET 1 OF 2							
DRAWN MS	DESIGNED JB	APPROVED IW	DATE MAY 2023				
SCALE 1:500@A1	JOB NO. 20–074	DRG. NO. T4240	REVISION -				
© 2015. This drawing is copyright. No part of this document DEC. be re-produced or transmitted in any form or stored in any retrieval system o any nature without the written permission of the consulting engineer as copyright holder except as agreed for use on the project for which the document was originally issued.							

May 30, 2023 - 4:26pm Drawing Location: \\wmfilesvr\Moylan\Projects\20\20-074 - Churchfields\Drawings\Waterman Moylan\Civil\Planning - Church Fields East Sector 4\Sector 4\Sector 4\20-074 - P4230-P4240 - Foul and Surface Water Longsections.dwg