

Fingal County Council Fingal County Development Plan



Open Space & High Amenity zoning

Fingal County Council Fingal County Development Plan Combairle Contae Phine Gall

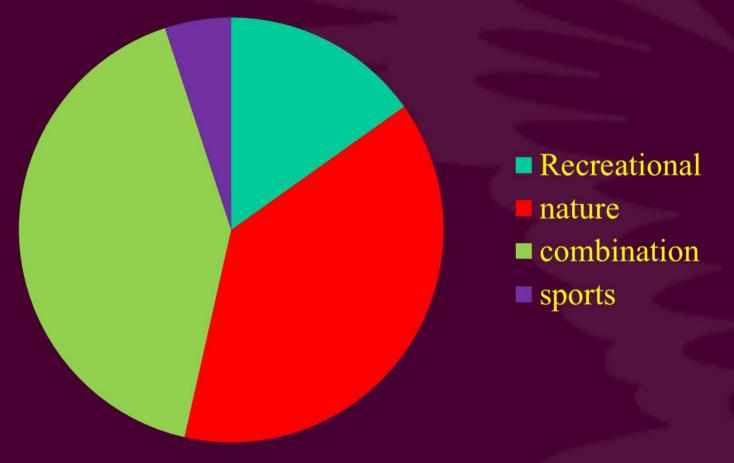


- GIM1: Provide new Active
 Recreation Hubs in Bremore Regional
 Park, St. Catherine 's Park , Lusk,
 Donabate Moore town/Old town
 (Swords), Drinan, Baldoyle
 Racecourse Park and Phoenix Park
 Racecourse
- GIM8: Provide new Regional Parks at the following locations: Baleally Lane, Moore town/Oldtown (Swords), Baldoyle, and Dunsink subject to Appropriate Assessment screening

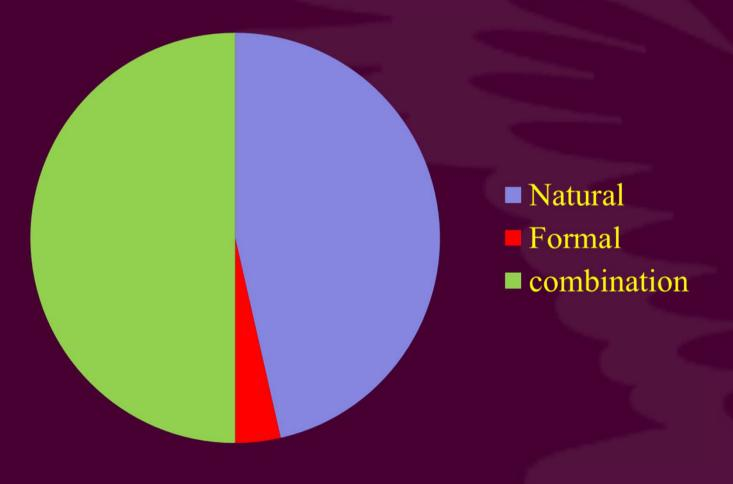




Feedback previous consultation: What should be the focus of the park?



Feedback previous consultation: What should the appearance of the park be?



Feedback previous consultation: What would you like to do in the park?

- 1. Long walks > 30mins
- 2. Admire the views
- 3. Relaxation
- 4. Dog walking
- 5. Short walk < 30 mins
- 6. Birdwatching
- 7. Picknicking
- 8. Attend playground
- 9. Cycling
- 10. Attend events

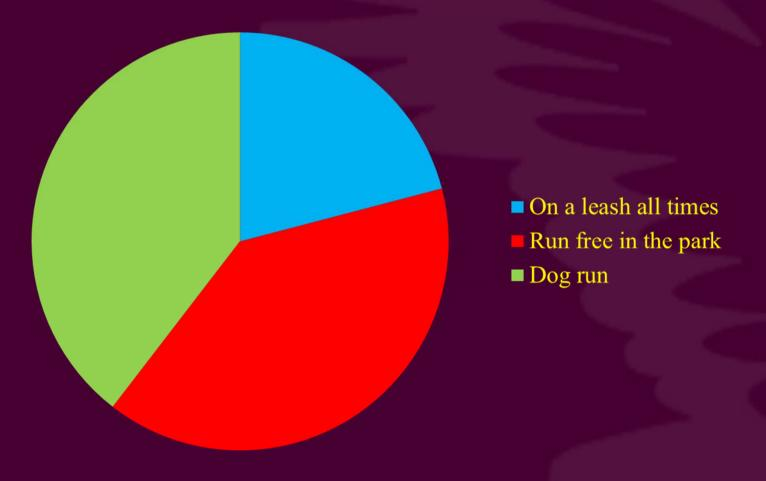
Fingal County Council Comb Stuffmary of feedback previous consultation

- 1. Expand playground to cater for older kids
- 2. Provide more facilities for all ages e.g. Skate park & BMX track, pitches, bowls lawn
- 3. Keep the area wild.
- 4. More trees and woodland to break up open landscape.
- 5. Provide access to wild area with good pathways
- 6. More car parking.
- 7. Signage
- 8. Provide toilets & Coffee dock
- 9. No kissing gates or other access restrictions



Feedback previous consultation:

Should dogs be on or off a leash in the park?



Fingal Combined and Explosion of the Preferred of the Pre









Fingal Wylver type of playground would you like to see?

Option A

Option B



Grazing or volunteers to maintain

Fingal County Council
Comhairle Contae Fhine Gall


meadow?



Feedback previous consultation:

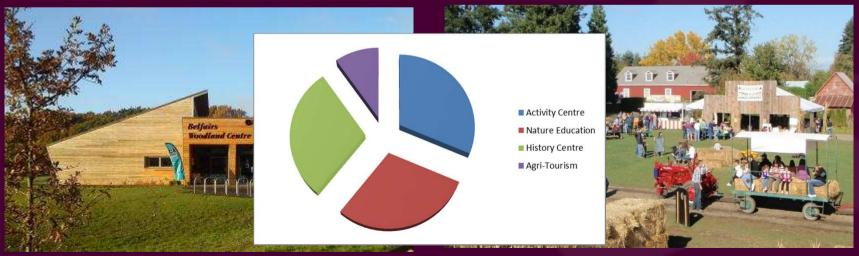
Activity centre Viking experience



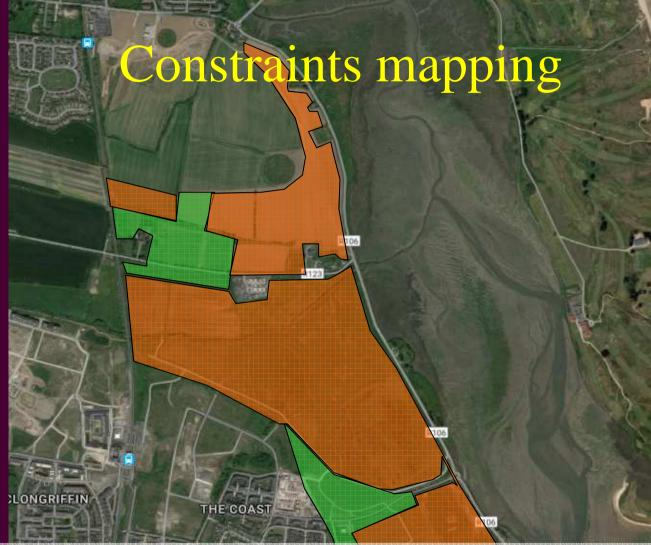


Nature Education centre

Agri-tourism



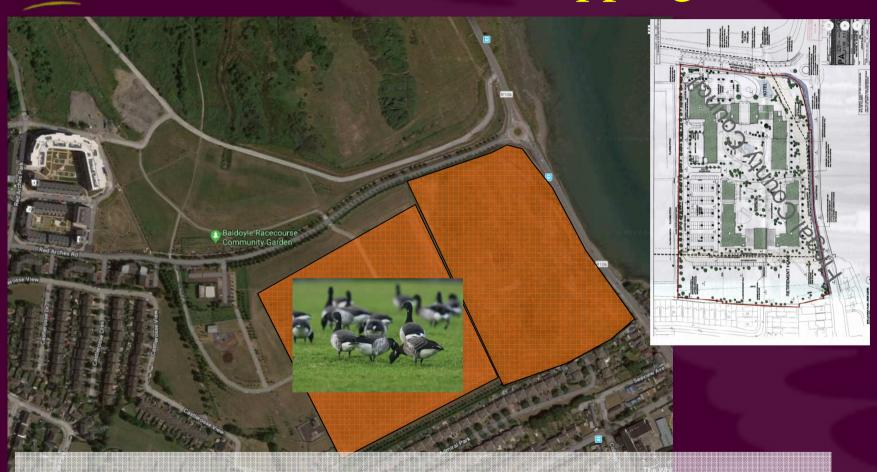




Total park is approx 100ha, but development of recreational facilities is limited to areas shown in green. Various constraints such as archaeology, flooding, nature conservation and existing planning permissions are relevant to this site.



Constraints mapping



Pitches are feeding grounds of Brent Geese from Baldoyle Bay. Removal of feeding grounds not permitted under EU Habitats Directive. Field along coast road has planning permission for hotel and nursing home.



Constraints mapping



Area designated as a Special Area of Conservation under EU Habitats Directive. To be maintained for rare plants and estuarine birdlife. Southern area set aside for nature conservation to facilitate greenway development through SAC.



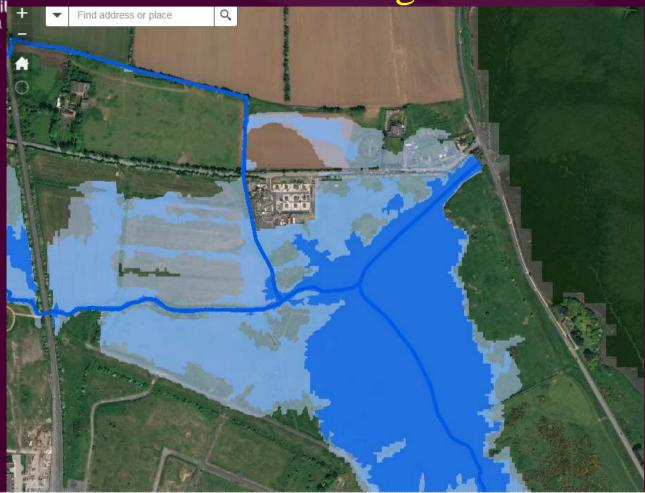
Constraints mapping



Alternative feeding grounds provided for migratory birds and native farmland birds as part of planning conditions for Portmarnock South development



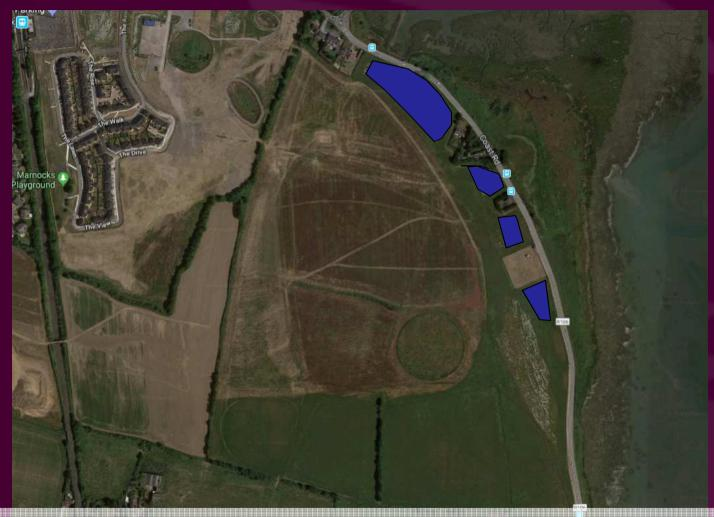
Fingal County Council Comhairte Contae Fhine Gall Flooding



Only pathways and grass pitches can be developed in floodplain, no other more intensive recreational facilities. Infilling of floodplain not permitted.



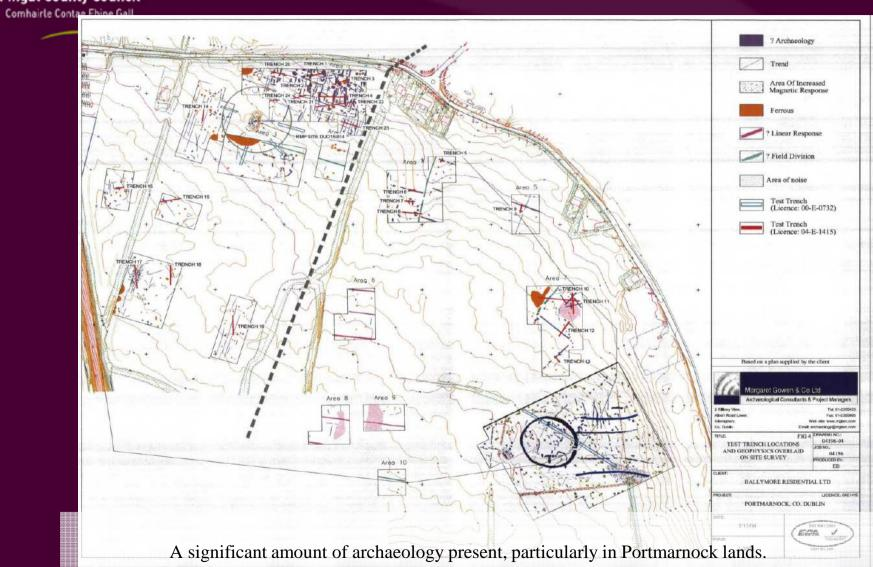
Flooding



SUDS pond and other wet sites in winter. Not suitable for sites for intensive recreational use



Archaeology





Please see design drawings for details of the proposed park layout and facilities



Next Steps

- Consider results public consultation and make changes & improvements to the design where appropriate and possible
- Finalise detailed design and supporting documentation
- Planning Application for park development to An Bord Pleanala in Q3 2019



Contact Details

Hans.visser@fingal.ie